

#### TOWN OF ERIN COMMITTEE OF ADJUSTMENT NOTICE OF PUBLIC HEARING OF APPLICATION FOR MINOR VARIANCE A19-23 Planning Act, R.S.O. 1990, Chap.P.13, ss.45 (5)

The Committee will give consideration to the minor variance application on:

# Date:Wednesday, December 20, 2023 at 6:00 pmLocation:In-person at Town Hall, Council Chambers

Please submit written submissions and/or register to make oral submissions prior to **4:00 p.m.** on the consideration date. The Public is encouraged to make oral submissions by pre-registering with the Secretary-Treasurer of the Committee of Adjustment by emailing <u>coa@erin.ca</u> or calling the contact information listed below with your name and phone number. Please indicate the application number or address of the property you wish to speak to.

Your submissions, including any personal information you provide, will become part of the decision making process of the application and will be posted on the internet. Pursuant to Section 27 of the *Municipal Freedom of Information and Protection of Privacy Act, R.S.O. 1990, c.M56*, as amended, public feedback to planning proposals is considered a public record and will be disclosed to any individual upon request.

### Applicant and Property Information

File Number:	A19-23	Subject Property Zoned:	Α
Owners:	Gary and Gina Cabral	Zoning By-law:	07-67
Property Address:	9650 Sideroad 5		
Legal Description:	Part Lot 6, Concession 10	E	

### **Purpose of Application**

The applicant requests approval of this application, in order to obtain a building permit for the proposed accessory building.

#### **Requested Variance**

Details of the variance is as follows:

Section 4.2.3To permit an accessory building with aThe building height of an accessory building usedmaximum building height of 5.828 metres.for an agricultural use in an "A" zone shall notmaximum building height of 5.828 metres.exceed 11.0 m. The building height of all otheraccessory building in the "A" zone shall not exceed	By-law Requirement	Relief Applied For
4.5 m.	<u>Section 4.2.3</u> The <i>building height</i> of an <i>accessory building</i> used for an <i>agricultural use</i> in an "A" zone shall not exceed 11.0 m. The <i>building height</i> of all other <i>accessory buildings</i> in the "A" zone shall not exceed	To permit an accessory building with a maximum building height of 5.828 metres.



#### TOWN OF ERIN COMMITTEE OF ADJUSTMENT NOTICE OF PUBLIC HEARING OF APPLICATION FOR MINOR VARIANCE A19-23 Planning Act, R.S.O. 1990, Chap.P.13, ss.45 (5)

#### **PUBLIC PARTICIPATION**

Any person or public body is entitled to attend the public meeting and make written or oral submissions on the proposed variance.

#### NOTICE OF DECISION AND APPEAL RIGHTS

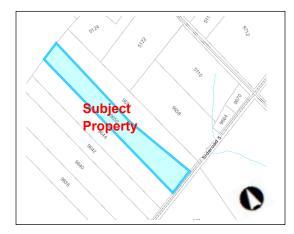
If you wish to be notified of the decision of the Committee of Adjustment for the Town of Erin in respect of this application, you must submit a written request to the Secretary-Treasurer of the Committee of Adjustment for the Town of Erin at the address provided below.

Be advised that only the applicant, the Minister or a specified person or public body that has an interest in the matter may appeal the decision of the Committee to the appeal body in accordance with subsection 45(12) of the Planning Act.

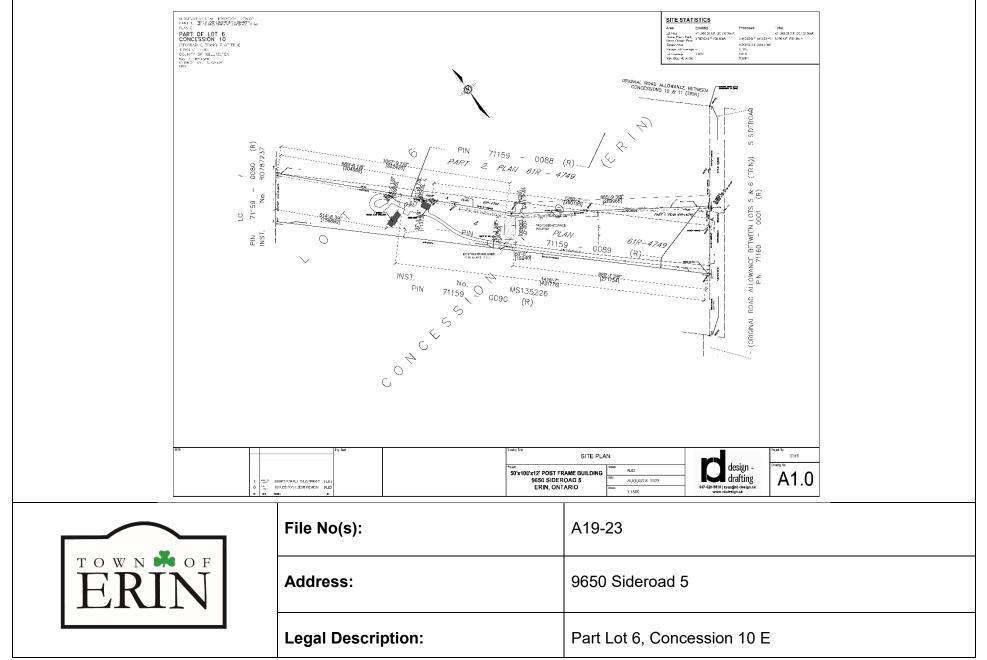
**ADDITIONAL INFORMATION** regarding this application, including information about appeal rights, is available between 8:30 a.m. and 4:30 p.m. at the Town of Erin Municipal Office.

Dated at the Town of Erin This 5<sup>th</sup> day of December, 2023.

Justin Grainger, Secretary-Treasurer Town of Erin 5684 Trafalgar Road Hillsburgh, ON N0B 1Z0 P 519.855.4407 X223

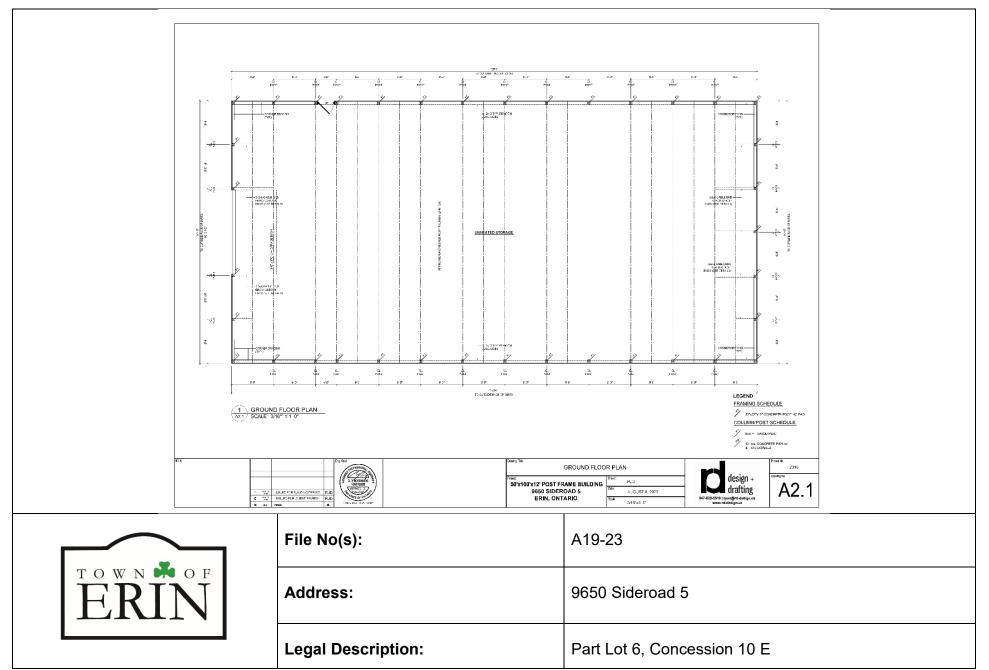


### Attachment A – Site Plan

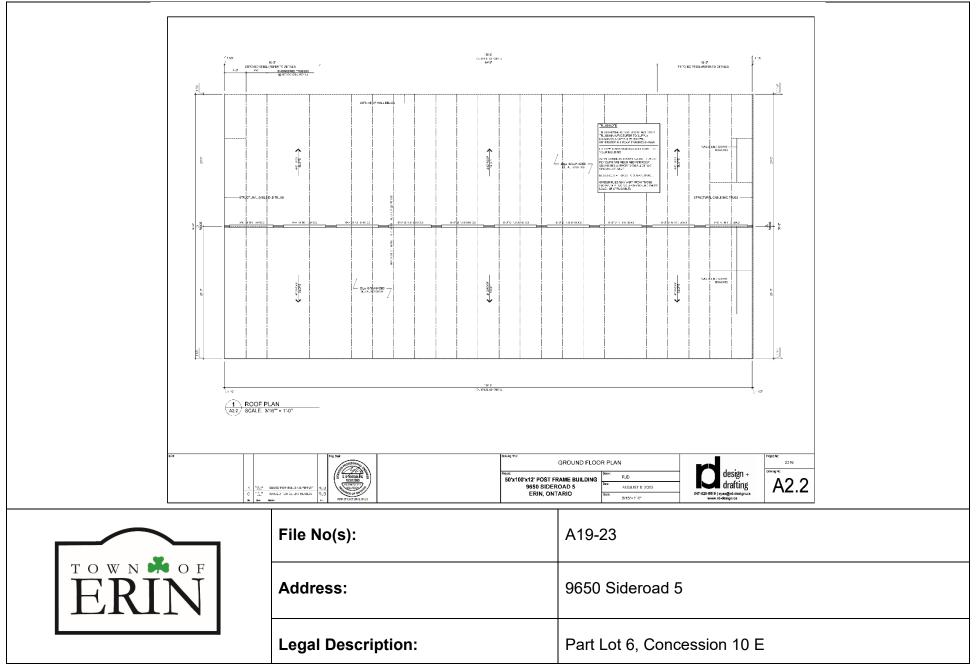


#### in in 4 8 14 8 24 , I din a constante da constante constante da co é**n** é. Per Ř 0 Ť 18 Ì ð Ť ð UNEXCAVATED - 33 Å ď 88 -39 ď Con the Š 2 202 LEGEND ERAMING SCHEDULE $\begin{pmatrix} 1 \\ A_{2,0} \end{pmatrix} \begin{array}{c} \text{FOUNDATION PLAN} \\ \text{SCALF} & 3/16^{11} \pm 1^{1}.0^{11} \end{array}$ У 12 самия соловете воо тисяно COLUMN/POST SCHEDULE 2 CORTINGED FOST 2 IF AN CONCRETE FIER # 4- THE CONSES FOUNDATION PLAN 2316 design R.D x: 50'x100'x12' POST FRAME BUILDING A2.0 drafting March 100 March 100 Parallel March 1 9650 SIDEROAD 5 ERIN, ONTARIO AL-GUST 8, 2023 SSUED FOR CLEAR MEMORY 647 428 5318 | ryangrd dee www.rd-design.ca 346 = 140 File No(s): A19-23 TOWN O F 9650 Sideroad 5 Address: Legal Description: Part Lot 6, Concession 10 E

## **Attachment B – Foundation Plan**

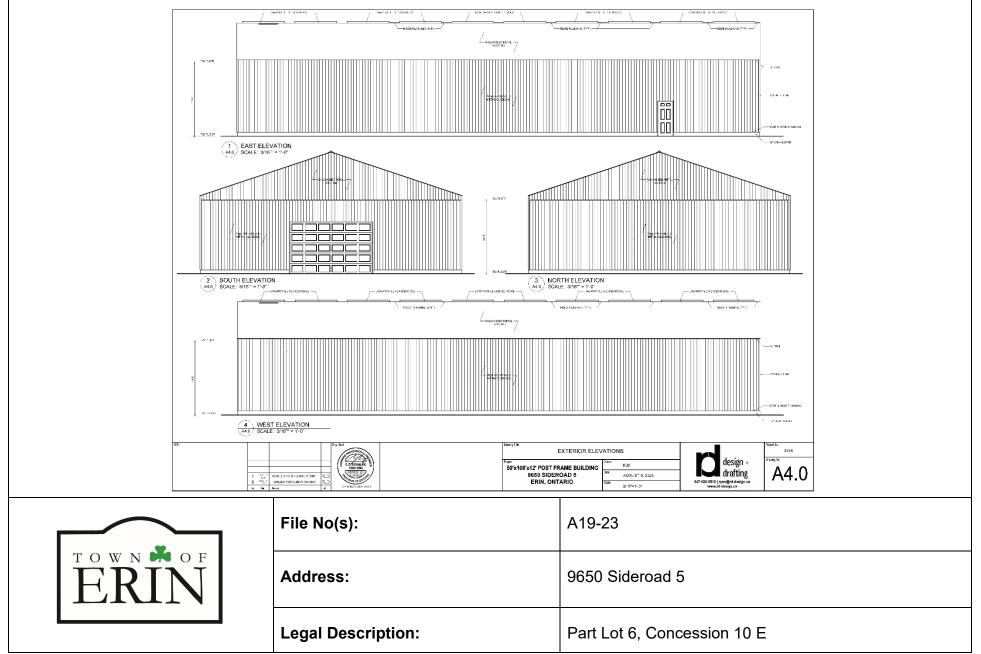


## Attachment C – Ground Floor Plan

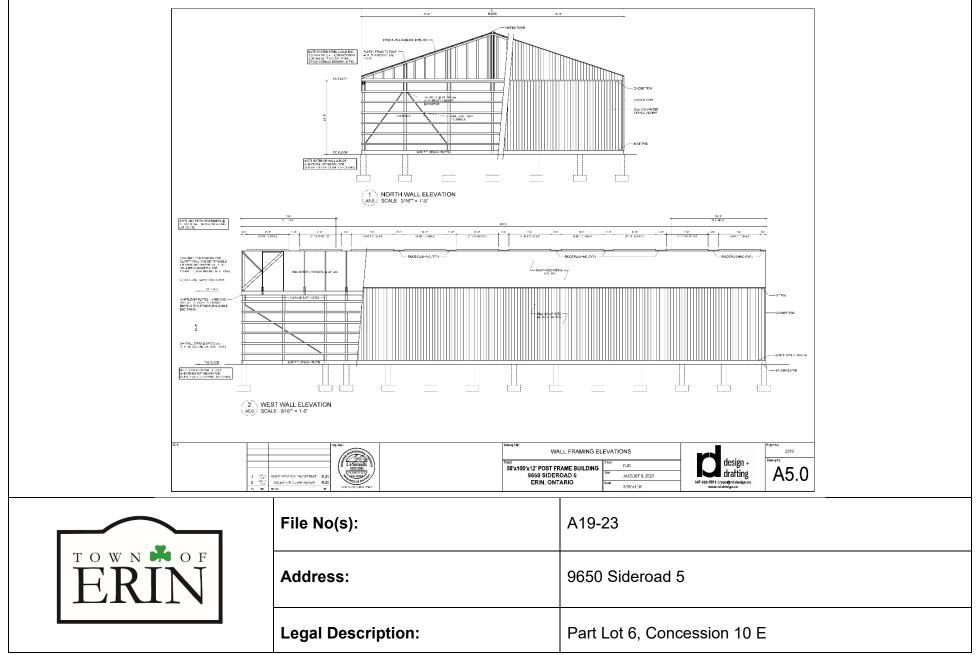


### Attachment D – Ground Floor Plan

### **Attachment E – Exterior Elevations**



### **Attachment F – Wall Framing Elevations**



### **Attachment G – Wall Framing Elevations**

