



# Welcome to the Erin Wastewater System Public Information Centre

7:00 PM to 9:00 PM



## Purpose of the Public Information Centre

e

This Public Information Centre has been coordinated to provide local residents with information pertaining to upcoming construction activities.

Our team members are wearing name tags, please approach them to ask questions.

If you're with the media, **please acknowledge yourself** at sign-in so we can provide you with a media identification tag.



### Wastewater System Plan Overview

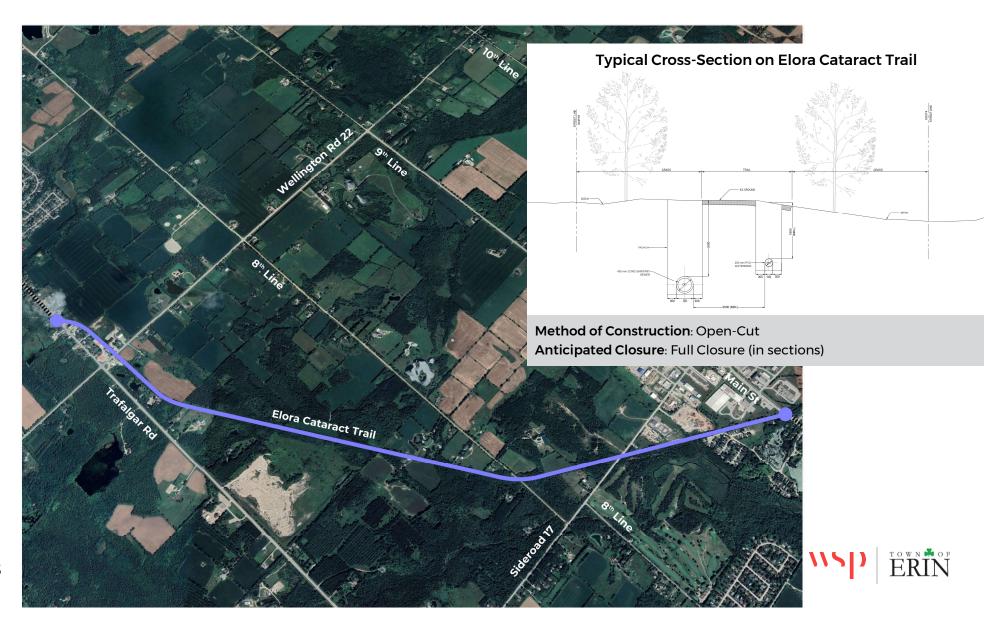




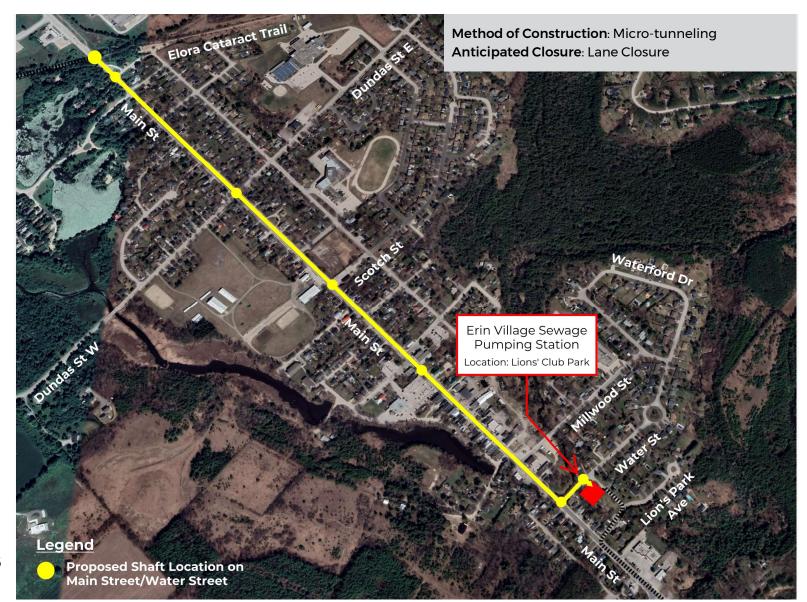
### Hillsburgh Gravity Sewer



### **Elora Cataract Trail Gravity Sewer**



### **Erin Village Gravity Sewer**





### **Erin Village Sewage Pumping Station**

#### Plan View - Lions' Club Park





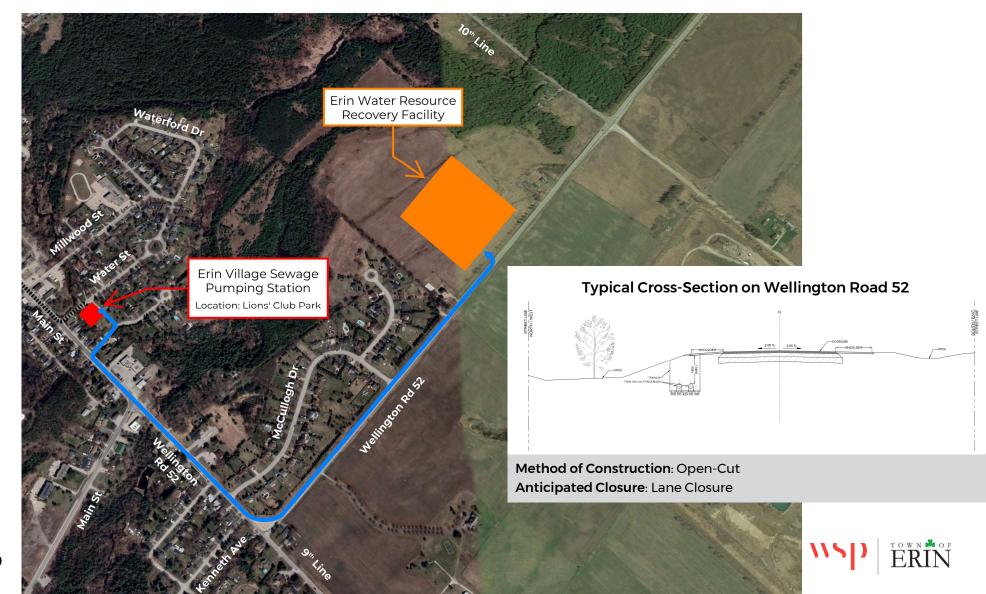
### **Erin Village Sewage Pumping Station**

#### 3D Conceptual View – Lions' Club Park



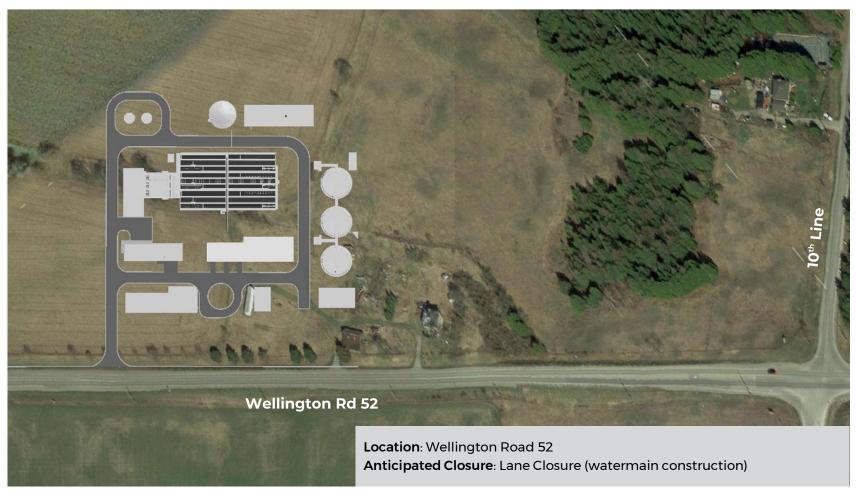


### **Erin Village Twin Forcemains**



### Erin Water Resource Recovery Facility

#### **Plan View**







#### ERIN

#### Micro-tunneling Method

- Micro-tunneling is a trenchless tunnel construction method that is widely used for the installation of sewer, water and gas pipelines, and telecommunications cables.
- Micro-tunnel boring machines use laser-guided remote control and therefore best suited for pipelines that require precise grades, such as gravity sewers.
- Micro-tunneling involves constructing shafts and tunneling from shaft to shaft. The shafts are constructed without open excavation.
- > In comparison to the traditional open-cut pipe installation method, micro-tunneling is **less disruptive** in nature and has a **lower carbon footprint**.

Want to know more? Check out our short video on how microtunneling shafts are constructed.

If the TV/video station is not immediately visible, please ask one of our team members to direct you to the appropriate area.



### Mitigation of Environmental Impacts



#### from Construction Activities

Environmental considerations related to construction activities have been at the forefront of attention throughout the project planning phase.

Sustainable planning and conservation have been embedded into the design of the Erin Wastewater System project.



#### **Tree Protection Plan**

Preserve and protect healthy trees where possible, and offset impacts by planting multiple trees for each tree removed.



#### **Trenchless Pipe Installation**

Less disturbance to the surrounding environment and lower carbon footprint than traditional open-cut installation.



#### **Trail Restoration**

Following pipe installation, the Elora Cataract Trail will be restored to its original condition or better.



#### **Recycled Construction Materials**

Existing native materials such as soil will be used during the restoration phase of construction works.



#### **Erosion and Sediment Controls**

Multi-barrier approach employing various controls to protect natural features from erosion and/or sediment accumulation.



#### **Limited In-Water Work**

When possible, trenchless pipe installation will be applied at creek crossings to reduce or eliminate the need for in-water work.







Various measures will be implemented to limit the impact of disruptions caused by construction activities on the community.



Routine road cleaning to minimize dust and air emissions



Construction activities will be planned in accordance with noise bylaw requirements



Required closures will planned to minimize disruptions to traffic flow and recreational activities

The closures proposed below are anticipated based on current construction plans but may be subject to change.



#### **Lane Closures**

- Main Street, Erin Village
- Wellington Road 52, Erin Village
- Trafalgar Road, Hillsburgh



#### **Full Closures**

• Elora Cataract Trail (in sections)

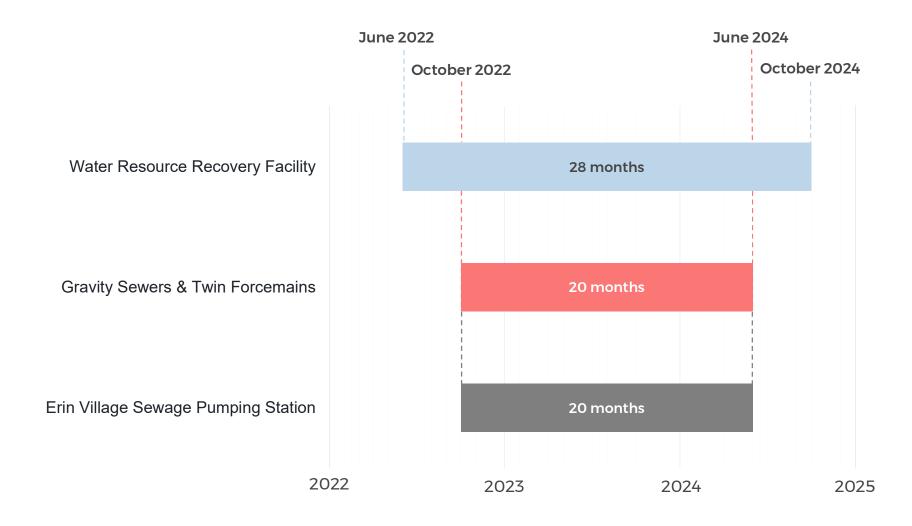


#### **Restricted Access**

• Lions' Club Park, Erin Village



#### **Construction Schedule**







## Thank you for attending

If you have additional questions, please contact us at:



communications@erin.ca



(519) 855-4407



